# FIRST REPORT ON SWIMMING TRACE FOSSILS OF FISH FROM THE UPPER PERMIAN AND LOWER TRIASSIC OF THE DOLOMITES (ITALY)

# Ausonio RONCHI¹, Giuseppe SANTI¹, Lorenzo MARCHETTI², Massimo BERNARDI³ & Piero GIANOLLA⁴

<sup>1</sup> Dipartimento di Scienze della Terra e dell'Ambiente, University of Pavia, Italy;
e-mails: ausonio.ronchi@unipv.it; gsanti@unipv.it

<sup>2</sup> Urweltmuseum GEOSKOP/Burg Lichtenberg (Pfalz), Thallichtenberg, Germany;
e-mail: lorenzo.marchetti85@gmail.com
3 MUSE – Museo delle Scienze, Trento, Italy;
e-mail: massimo.bernardi@muse.it

<sup>4</sup> Dipartimento di Fisica e Scienze della Terra, University of Ferrara, Italy;
e-mail: piero.gianolla@unife.it

Ronchi, A., Santi, G., Marchetti, L, Bernardi, M. & Gianolla, R., 2018. First report on swimming trace fossils of fish from the Upper Permian and Lower Triassic of the Dolomites (Italy). *Annales Societatis Geologorum Poloniae*, 88: 111–125.

**Abstract**: In the Upper Permian continental to marginal-marine succession of the Southern Alps (Dolomites, north Italy), the ichnological record consists of diverse vertebrate footprints and non-diverse invertebrate trace fossils, mainly occurring in the "Bletterbach ichnoassociation" of the Val Gardena Sandstone Formation. After the Permian-Triassic Boundary event, vertebrate ichnoassociations are scarce until the Middle Triassic (Anisian), whereas the uppermost Permian-Lower Triassic Werfen Formation preserves a rich invertebrate trace-fossil record. To date, fish body and trace fossils (*Undichna*) are very rare in the pre- and post-extinction deposits of the Dolomites; only *Undichna gosiutensis* Gibert, 2001 was identified in the "Voltago Conglomerate" (Middle Anisian), whereas some unidentified fossil fish casts were found in the Permian Val Gardena Sandstone and some fish remains in the overlying Werfen Formation.

Recently, for the first time, fish trails have been discovered in the Val Gardena Sandstone (Lopingian) and in the Werfen Formation (Campil member, Early Triassic, Smithian). Val Gardena Sandstone yielded *Undichna* cf. *quina* Trewin, 2000 and *U. bina* Anderson, 1976 and these represent the oldest fish trails found in the Southern Alps so far. Conversely, the specimens found in the Werfen Formation can be assigned to *Undichna* cf. *britannica* Higgs, 1988. They represent the oldest Mesozoic record of fish trace fossils in northern Italy and one of the few records of *Undichna* from marine environments. These trace fossils are consistent with the fossil association found in the two formations and reflect fish swimming activity in different environments: in very shallow, calm, brackish distal-floodplain to marginal-marine environments in the Late Permian, in association with abundant and diverse tetrapod tracks, and non-diverse invertebrate trace fossils, and in inter- to subtidal calm, shallow, marine environments in the Early Triassic, together with abundant, but not diverse invertebrate trace fossils.

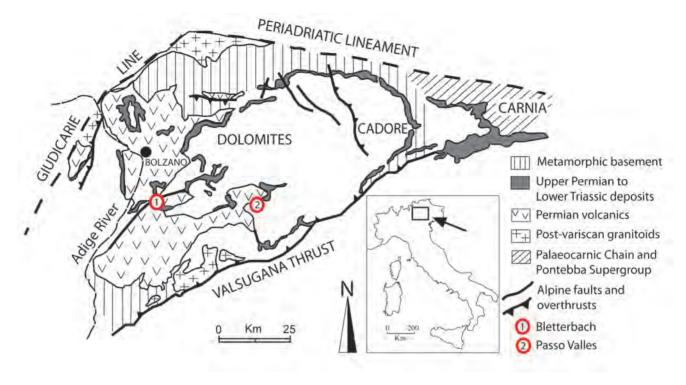
**Key words**: Trace fossils, *Undichna*, Permian, Triassic, northern Italy.

Manuscript received 21 April 2018, accepted 31 October 2018

### **INTRODUCTION**

Trace fossils, being rarely transported, represent an *in situ* record of ancient biogenic activities, and in shallow marine settings, can provide an important insight into benthic life (e.g., Seilacher, 1967; Leonardi, 1987; Buatois and Mángano 2011). This work deals with the recent discovery of *Undichna* fish trails in the Upper Permian and Lower Triassic deposits of the Southern Alps of Italy (Fig. 1). They

represent the first record of fish trace fossils in the stratigraphical units below and above the Permian-Triassic Boundary (PTB). Undetermined fish casts are known from Upper Permian strata (Conti *et al.*, 1975) and other fossil remains, referred to *Archaeolepidotus leonardi* and *Paralepidotus? moroderi*, were determined by Accordi (1955, 1956). According to this author, they were found in the Lower



**Fig. 1.** Simplified geological map of the Dolomites, Italy (redrawn from Massari *et al.*, 1994). Red circles mark the *Undichna* study sites. Inset shows the relative position of the study area within Italy.


Triassic Werfen Formation, but they probably should be referred to the Permian Bellerophon Formation (Sirna *et al.*, 1994; Blieck *et al.*, 1997).

Rich ichnoassociations, including vertebrate footprints (Avanzini *et al.*, 2011; Marchetti *et al.*, 2017c and references therein) and the traces and trackways of invertebrates (Conti *et al.*, 1977; Twitchett and Wignall, 1996; Hofmann *et al.*, 2011; Baucon and Neto de Carvalho, 2016), have been widely reported from the Upper Permian (Lopingian) – Triassic continental successions of the Dolomites.

Starting from the diagnoses and classification of Anderson (1970, 1976) and Fliri et al. (1970), trails of fish origin (Undichna) have been identified in different areas in strata dating back to the Devonian (Morrissey et al., 2004; Wisshak et al., 2004). After some pioneering works (Higgs, 1988; Turek, 1989), comprehensive revisions and descriptions of new ichnospecies have been proposed (Buatois and Mángano, 1994; Gibert et al., 1999; Trewin, 2000; Gibert, 2001; Soler-Gijón and Moratalla, 2001; Morrissey et al., 2004; Minter and Braddy, 2006; Costeur and Ezquerra, 2009; Buatois et al., 2010; Bordy et al., 2011; Lu et al., 2012). To date, in the Southern Alps, records of Undichna have been reported only by Todesco and Avanzini (2008), who identified Undichna gosiutensis Gibert, 2001 in the "Voltago Conglomerate" (Anisian, Middle Triassic). The new fish trails were discovered in the Val Gardena Sandstone (Late Permian) and in the Campil member of the Werfen Formation (Early Triassic, Smithian) and shed new light on the fauna that lived in the Southern Alps during the Permian-Triassic transition.


#### **GEOLOGICAL SETTING**

Two well-differentiated tectono-sedimentary cycles, separated by a first-order unconformity, are evident in the Upper Carboniferous to Lower-Middle Triassic of the Southern Alps domain (e.g., Italian IGCP 203 Group, 1986; Cassinis et al., 1988, 2012 and references therein; Massari et al., 1988, 1994). In the Dolomites area (Fig. 1), the Lower Permian volcano-sedimentary megasequence is unconformably overlain, after a marked stratigraphic gap of over 10 Ma, by the alluvial red beds of the Gröden/Val Gardena Formation (Fig. 2), which form the basis of the second megacycle. The sedimentary development of this megacycle was driven by thermal subsidence (Massari and Neri, 1997), and is evidenced by widespread interfingering of continental and shallow-marine facies. Because of the cooling of the crust, sedimentation of the Val Gardena Sandstone was laterally extensive and shallow-marine deposits of the Bellerophon Formation prograded stepwise westwards on a very gentle ramp. According to Massari et al. (1994) and Massari and Neri (1997), the Upper Permian megacycle continues up to the overlying Triassic, including the Werfen Formation (Induan-Olenekian p.p.; Fig. 3) up to the Lower Anisian shallow-water carbonates of the Lower Serla Formation (latest Olenekian – early Anisian). The marine transgression of the Neotethys to the west took place in several third-order sequences, ranging from coastal-plain environments with sabkha evaporites to shallow-shelf carbonates of the Bellerophon Formation. After the end-Permian mass extinction, the mixed shallow-marine carbonates and terrigenous sediments



**Fig. 2.** Generalized stratigraphic section of the Val Gardena Sandstone and Bellerophon formations at the Bletterbach Gorge, Redagno (redrawn from Ceoloni *et al.*, 1986). Fish outline marks the position of the *Undichna* discovery.

of the Werfen Formation were deposited during a long-lasting biogenic recovery period that lacked carbonate-producing organisms. The first Triassic carbonate platform was only established in the early Anisian (Lower Sarl/Serla Formation), and its rocks mark the top of the second megacycle (De Zanche *et al.*, 1993; Gianolla *et al.*, 1998; Gianolla and Jacquin, 1998; Neri *et al.*, 2007; Stefani *et al.*, 2010).



**Fig. 3.** Generalized stratigraphic section of the Werfen Formation (not to scale; slightly modified from Broglio Loriga *et al.*, 1983; Neri, 2007). Fish outline marks the position of the *Undichna* discovery.

#### Val Gardena Sandstone

Gardena Sandstone/Grödner Val Sandstein (Richtofen, 1860) (VGS) (Figs 1, 4) is a succession of Late Palaeozoic continental red beds, cropping out from the Giudicarie Valleys to the West and the Carnia area to the East, up to the border with Slovenia. The facies associations identified in the Val Gardena Sandstone indicate a fluvial-alluvial regime subject to rapid and erratic discharge fluctuations including alluvial fan through braided-stream and point-bar sequences, which show a final transition into a network of terminal fans of the distributaries of a fluvial system, encroaching on coastal-sabkha mud flats (Massari et al., 1988, 1994; Massari and Neri, 1997). The lowermost part of the Val Gardena Sandstone represents exclusively terrestrial strata composed of stacked upward-fining cycles (Massari et al., 1994), starting with coarse-grained sandstones or conglomerates at their bases that grade into shaly sandstone and siltstone towards the top. Conglomerate and sandstone are followed upward by reddish to locally variegated shaly siltstone to silty sandstone (Fig. 4B). The Val Gardena Sandstone red beds are laterally and upwardly replaced by the shallow-marine Bellerophon Formation related to the westward Palaeothethys transgression (Massari et al., 1988, 1994; Massari and Neri, 1997; Kustatscher et al., 2017), which in turn is overlain by the Lower Triassic Werfen Formation (Massari *et al.*, 1988, 1994; Cassinis *et al.*, 2012). The Bellerophon Formation gives way from gypsum-bearing sabkha sequences, through lagoonal marls and dolomites, to shallow-shelf fossiliferous limestones. Generally, this upper unit highlights an overall transgressive trend.

The age of these continental deposits has been discussed widely because of the poor chronological significance of a large number of fossils, which do not allow very precise dating. Both the rich tetrapod footprint assemblages, which are very common and well known in the Bletterbach outcrops (e.g., Leonardi, 1951; Leonardi *et al.*, 1975; Conti *et al.*, 1977; Ceoloni *et al.*, 1988; Valentini *et al.*, 2007, 2009; Bernardi *et al.*, 2015; Citton *et al.*, 2016; Marchetti *et al.*, 2017c), and the palaeobotanical and palynological associations (Kustatscher *et al.*, 2012, 2014 and references therein; Bauer *et al.*, 2014) are typical of Lopingian time. Other fossils include fish casts (Conti *et al.*, 1975), invertebrate traces, cephalopods and coprolites (Conti *et al.*, 1977) and insect herbivory (Labandeira *et al.*, 2016).

The two Permian specimens described in this paper occur in tabular, red and grey, fine-grained sandstone and mudstone of the Val Gardena Sandstone in the Bletterbach section and belong to the facies associations, interpreted as formed in coastal mud flats (Massari *et al.*, 1994), which preserve the most abundant and diverse tetrapod



**Fig. 4.** *Undichna*-bearing outcrops of the Upper Permian and Lower Triassic in the Dolomites. **A.** Lower-middle part of Werfen Formation (Lower Triassic) at Passo Valles. Smb: Siusi member; Gomb: Gastropod Oolite member; Cmb: Campil member. **B.** Upper Val Gardena Sandstone Formation (Upper Permian) in the Bletterbach Gorge. **C.** Muddy-silty, *Undichna*-bearing layers with load structures in the upper part of the Campil member (Lower Triassic) at Passo Valles. **D.** Medium-scale slump structures in the Campil member (Lower Triassic) at Passo Valles.

track ichnoassociation (e.g., Marchetti *et al.*, 2017c). The Bletterbach Gorge is undoubtedly one of the best localities of the Dolomites, where the Val Gardena Sandstone spectacularly crops out and where also the transition of this formation to the carbonates and evaporites of the Bellerophon Formation is very well exposed. This section was extensively studied, with regard to its sedimentology, stratigraphy and palaeontology (e.g., Ceoloni *et al.*, 1986; Conti *et al.*, 1997; Massari *et al.*, 1988, 1994; Cassinis *et al.*, 1999, 2012; Kustatscher *et al.*, 2017; Marchetti *et al.*, 2017c). Recent reviews dealt with the terrestrial palaeoenvironment and biota in the Bletterbach Gorge, particularly with regard to the palaeobotany (Kustatscher *et al.*, 2012, 2014, 2017) and the vertebrate palaeontology (Bernardi *et al.*, 2017; Marchetti *et al.*, 2017c).

## **Werfen Formation (Campil member)**

The overlying Werfen Formation (latest Permian to late Olenekian) (Figs 3, 4) consists of a strongly variable sequence of mixed terrigenous siliciclastic and carbonatic lithofacies, organized in transgression/regression cycles, differing in order and frequency. For detailed descriptions of lithology and biostratigraphy, see Broglio Loriga et al. (1983, 1990). These authors introduced a division of the Werfen Formation into nine informal members (Tesero, Mazzin, Andraz, Siusi, Gastropodenoolith, Campil, Val Badia, Cencenighe, San Lucano). This formation is mostly shallow marine, although minor, subaerial episodes within the framework of transitional continental-marine environments do occur in some of its members (Broglio Loriga et al., 1983; De Zanche et al., 1993; Neri et al., 2007). This is the primary reason why the Lower Triassic of the Southern Alps is characterised by the scarce presence of continental vertebrates, a factor that is undoubtedly linked to environmental conditions (palaeogeography), which did not favour the permanence of complex and consistent biotas in the region (Avanzini et al., 2011). Nonetheless, Avanzini and Mietto (2008) noted that vertebrate tracks (Rhynchosauroides palmatus Lull, 1942 and R. schochardti Rühle Von Lilienstern, 1939) are present in the upper three members of the formation (Campil, Cencenighe and San Lucano members). They were found near Recoaro, in Val Gardena (Bulla/Pufels), and in Val Travignolo (Conti et al., 2000; Mietto, 1986; Avanzini and Mietto, 2008; Avanzini et al., 2011). Invertebrate trace fossils are relatively abundant in the Werfen Formation and bear witness to the different recovery phases of the ichnoassociation after the PT extinction (e.g., Twitchett and Wignall, 1996; Hofmann et al., 2011; Baucon and Neto de Carvalho, 2016)

The Campil member consists of red siltstone and sandstone deposited on a shallow marine shelf (Broglio Loriga et al., 1983; Broglio Loriga et al., 1986 in Italian IGCP Project 203, 1986). This member conformably overlies the Gastropodenoolith member without any major change in the depositional pattern. It differs from the underlying unit only in lithology as it is almost completely made of terrigenous sediments; however, sparse calcarenite layers (bivalve packstone, oolitic grainstone, commonly with some terrigenous content), do occur (Broglio Loriga et al., 1990). The typical depositional theme is represented by wave-dominated, shallowing-up sequences consisting of mudstone-dominated, mixed and sandstone-dominated lithofacies (Broglio Loriga et al., 1986, 1990; Neri, 2007; Hofmann et al., 2015).

The fossil invertebrates of the lower Campil member does not substantially differ from that of the underlying unit, whereas in the upper part there is a remarkable increase in the occurrence of pectinids and other peculiar bivalves (Broglio Loriga et al., 1990; Neri, 2007; Neri et al., 2007; Hofmann et al., 2015). Also, in the upper part of the unit, the trace fossil Asteriacites records the occurrence of ophiuroids (Preaplocoma sp.; Broglio Loriga et al., 1990). The Campil member shows an abundant trace fossils characterized by excellent preservation and low diversity. Documented ichnotaxa include Asteriacites lumbricalis. Gyrochorte comosa, Diplocraterion habichi and Planolites beverleyensis (Baucon and Neto de Carvalho, 2016). According to Brandner et al. (2009), Diplocraterion, undetermined burrows, micro-ripples and wrinkle structures are recurrent in the Campil member. Most typical are "Kinneyia" structures, millimetre-scale winding ridges resembling small-scale interference ripples, usually preserved on the flat upper surfaces of siltstone or sandstone beds. As suggested by Porada and Bouougri (2007), these structures may have formed underneath microbial mats. In the sandy lithofacies, different kinds of parallel and cross-laminations occur; in the thicker strata, a coarsening-upwards microsequence with parallel lamination at the base, then hummocky cross-lamination and wave ripples at the top, can be also observed (Broglio Loriga et al., 1983). The Campil member is considered mostly Smithian (early Olenekian) (Nammalian of Broglio Loriga et al., 1990 and references therein; Twitchett, 2000), mainly on the basis of the presence of Costatoria rubrotunda (Bittner).

The *Undichna* sample was recovered during a field trip in the Passo Valles area, *in situ* in the upper part of Campil member (Figs 3, 4A). The *Undichna*-bearing deposits consist of grey siltstones. These deposits are interpreted as formed in a very shallow-marine and muddy setting above the wave base.

#### MATERIAL AND METHODS

During geological surveys of the Upper Permian-Lower Triassic successions of the Southalpine, specimens of Undichna were found in two different sections and units. Two slabs from the Val Gardena Sandstone (Late Permian) show impressions of fish trails and both are in association with vertebrate tracks. These specimens are stored at the Museum of Palaeontology of the University "La Sapienza" of Rome (acronym UR-NS) and in the Museum of Geology and Palaeontology of the University of Padua (acronym MGP-PD). Specimen UR-NS 34/105 is a reddish, parallel-laminated, fine-grained sandstone slab with small tetrapod tracks and ripple marks, preserved in convex hyporelief, and comes from the fine-grained deposits of the Bletterbach section (Fig. 2). It was collected by the Conti-Nicosia team during their palaeontological surveys in the eighties-nineties. Specimen MGP-PD 26594 is a grey, fine-grained sandstone with tetrapod tracks and tail impressions, preserved in concave epirelief, collected by P. Leonardi in the fifties from the same locality and stratigraphic interval. This is also the slab containing the holotype of *?Nanopus grimmi* and *Prochirotherium permicum* Leonardi, 1951; which are small tetrapod tracks preserved in convex hyporelief.

Another slab, a grey siltstone with trace fossils preserved in convex hyporelief (Fig. 3) from the Campil member (Lower Triassic), is stored in the Dipartimento di Scienze della Terra e dell'Ambiente of the University of Pavia (specimen UPTF-CAM 1).

The parameters utilized for the measurements are those proposed by Cardonatto and Melchor (2014).

#### SYSTEMATIC PALAEOICHNOLOGY

Ichnogenus *Undichna* Anderson, 1976 *Undichna* cf. *quina* Trewin, 2000 Fig. 5

**Locality**: Bletterbach Gorge (Aldino-Redagno, Bolzano). Val Gardena Sandstone (Italy).

Material: UR-NS 34/105, convex hyporelief.

**Description**: The trail consists of a regular succession of a pair of sinusoidal, interwined, in-phase, horizontal waves. The wavelength is 98.9–100–121.1 mm. The maximum amplitude of pectoral or pelvic fin wave is 24.4–33.3 mm. The pelvic fin wave cuts the pectoral fin wave and has a slightly larger amplitude. The course of the trail is partially interrupted at two different points. The trail seems to lack the outer waves and the caudal trail. On the same surface are isolated tetrapod footprints (cf. *Procolophonichn*-

ium isp.) and parallel ripple crests.

Remarks: Undichna quina was first introduced by Trewin (2000); the general morphology of the trail from the Val Gardena Sandstone is very similar to those figured in numerous studies because of the in-phase, interwined, horizontal waves (e.g., Trewin, 2000; Lucas et al., 2004; Minter and Braddy, 2006; Fillmore et al., 2011; Cardonatto and Melchor, 2014 and so on). Compared with complete specimens (e.g., the *U. quina* from the continental Abrahamskraal Formation of South Africa, shown in Fig. 8A), the trail from the Val Gardena Sandstone presents some differences; in the slab, only a side of the trail is impressed and is composed of impressions of the pectoral and pelvic fins. The caudal fin impression is also lacking. The only Undichna ichnospecies with intertwined and in-phase waves, without grooves are *U. gosiutensis*, *U. insolentia* and *U.* quina. However, U. insolentia is a very complex trace and when incomplete is characterized by at least four parallel waves (e.g., Anderson, 1976); thus it can be excluded from consideration. In terms of its morphology, the trail from the Val Gardena Sandstone seems to show a strong similarity with *U. quina* (Trewin, 2000, figs 3, 4; Minter and Braddy, 2006, fig. 2K; Fillmore et al., 2011, fig. 3). Following the interpretation of Minter and Braddy (2006) about the synonymy of *U. gosiutensis* with *U. quina*, but having an incomplete trackway, the present authors assign this material to *U*. cf. *quina*.

*Undichna bina* Anderson, 1976 Fig. 6

**Locality**: Bletterbach Gorge (Aldino-Redagno, Bolzano). Val Gardena Sandstone (Italy).

Material: MGP-PD 26594, concave epirelief.

**Description:** The trail consists of one pair of partially deformed, parallel, in-phase and slightly sinusoidal waves. The course of the trail is interrupted by crossing of the grooves, probably a vertebrate tail impression. In fact, some of them are associated with tetrapod tracks (*Rhynchosauroides* isp.).

**Remarks**: This impression is a very simple trail, the simpler of ichnospecies described by Anderson (1976) and despite its incompleteness, the peculiarities of the ichnospecies can be clearly observed. This trail consists of one pair of clear-cut lines, a constant distance apart. These usually follow a sinusoidal or slightly asymmetrical, sinusoidal course, but in places they may undulate in an irregular way; they are never entirely straight (Anderson, 1976).

Partial preservation of the trail may result in potential confusion with invertebrate trackways or with vertebrate tail impressions; yet the lack of clearly associated autopodia impressions and the parallelism support a fish origin. Higgs (1988) provided a discussion of *U. bina* and Minter and Braddy (2006, tab. 1) analysed its temporal and geographical distribution.

Undichna cf. britannica (Higgs, 1988)


Fig. 7

**Locality**: Passo Valles (N Italy). Werfen Formation (Campil member)

Specimen: UPTF-CAM 1, convex hyporelief.

**Description:** An incomplete trail that consists of intermittent components, characterized by a pair of a partial, horizontal, intertwined, out-of-phase and sinusoidal waves. In addition, probably the ventral fin impressed an outer short, slightly oblique trail. Measurements of the individual components are difficult; the almost complete trail (Fig. 6B, arrow) has a wavelength of about 39 mm.

**Remarks:** Notwithstanding the incompleteness of the trail, the fairly-good preservation of at least two portions of the slab, allows further discussion. Three ichnospecies of *Undichna* are seen in the out-of-phase sinusoidal waves: U. britannica, U. consulca and U. radnicensis. The main difference between these ichnospecies is in the morphology of the outer grooves. In fact, in U. consulca, the furrows impressed by the fish's belly (Higgs, 1988) are evident, whereas in U. britannica these are not present. Also, the development of the outer grooves is different: straight in U. consulca and short and oblique in U. britannica. Turek (1989) formalized the new ichnospecies *U. radnicensis*, a fish trail very similar to *U. britannica*, but one in which the outer grooves are more continuous (Minter and Braddy, 2006). In the slab from Campil member, the general morphology of the fish trail is similar to that of *U. britannica* (see Buatois and Mángano, 1993, 1994) and the complete and continuous U. britannica from the continental Abrahamskraal Formation of South Africa shown in Fig. 8B, C). Howev-



**Fig. 5.** Undichna cf. quina. UR-NS 34/105, Val Gardena Sandstone Formation, Lopingian, Italy. **A.** Interpretive drawing. In red, the anterior lateral fin trace and in yellow, the posterior lateral fin trace (larger amplitude; cuts the anterior trace). The two sinusoids are roughly in phase. Note the tetrapod footprints and the parallel ripple crest – dashed lines. **B.** Photograph, convex hyporelief. **C, D.** Enlargements of portions of the trace; arrows highlight the sinusoid superimposition.

er, the incompleteness of UPTF-CAM 1 prevents a definitive classification. Therefore, it is referred as *U. cf. britannica*.

# STRATIGRAPHY AND THE TRACEMAKERS

Minter and Braddy (2006) documented the chronostratigraphic distribution of known *Undichna* ichnospecies. The first appearance of *U. quina* corresponds to the Late

Carboniferous of Argentina (Cardonatto and Melchor, 2014), whereas the youngest is represented by its presence in the Jurassic (Gibert, 2001). Therefore, the Italian specimen of *U. cf. quina* (Lopingian) falls within this stratigraphic range.

The oldest record of *U. bina* is from the Early Carboniferous of eastern Canada (Cameron *et al.*, 1998) and the youngest one from the Late Cretaceous of Argentina (Cardonatto and Melchor, 2014, tab. A.2). The discovery in the Val Gardena Sandstone together with *U. quina*, constitutes



**Fig. 6.** *Undichna bina*. MGP-PD 26594, Val Gardena Sandstone Formation, Lopingian, Italy. **A.** Photograph, concave epirelief. Arrows indicate the trace fossil. **B.** Interpretive drawing. The trace fossil is highlighted in yellow. Note the slight sinuosity and the two parallel traces. Note tetrapod footprints and supposed tail impressions on the same slab.

the oldest fish trail recorded in this area so far. Both were found in marginal marine, alluvial palaeoenvironments.

*Undichna britannica* has an extensive chronological distribution, from the Late Mississippian of the USA (Fillmore *et al.*, 2011) until the Holocene (Gibert *et al.*, 1999). Most

records occur in the Carboniferous to Middle–Late Triassic, with a gap in the Early Triassic and in the Jurassic. The discovery of *U.* cf. *britannica* in the Werfen Formation of the Dolomites potentially covers the Early Triassic gap, and it also constitutes the first Mesozoic record from Italy, before



**Fig. 7.** *Undichna* cf. *britannica*. UPTF-CAM 1, Werfen Formation, Campil member, Lower Triassic, Italy. **A.** Photograph, convex hyporelief. Note the discontinuity of traces. **B.** Enlargement of A. Arrow indicates the intersection of out-of-phase sinusoidal traces.


the only previous record of *Undichna* in the Southern Alps, the late Anisian *U. gosiutensis* documented by Todesco and Avanzini (2008). This represents also one of the rare occurrences of *Undichna* in fully marine environments (compare Minter and Braddy, 2006; Feng *et al.*, 2017).

As reported by Cardonatto and Melchor (2014), many potential trace makers could produce these trails. *Undichna bina* can be the impression of the pelvic or pectoral fins of palaeonisciforms (Anderson, 1976; Higgs, 1988; Trewin, 2000; Minter and Braddy, 2006), of flatfish (Lu, 2004), of chondroichthyes (in particular hybodont sharks) and of dipnoans, as well. In any case, the kind of fin, pectoral or pelvic, can indicate the locomotion type (anguilliform or subcarangiform). For *U. quina* and *U. britannica*, the most promising potential tracemakers are the palaeonisciforms with a subcarangiform locomotion type (Cardonatto and Melchor, 2014).

These observations have been supported by the fish impressions found in the Bletterbach area, which are supposed to be referable to palaeonisciforms or primitive holostei with small, even fins (Conti *et al.*, 1977). Besides, biomechanical analyses indicate that the fish, tracemakers of *Undichna*, must have been small in size (mostly less than 250 mm and up to 650 mm) in order to be preserved as a recognizable trail (Cardonatto and Melchor, 2014); this is consistent with the size of the fish impressions studied by Conti *et al.* (1975, 1977), ranging from 70 to 80 mm in length.

#### **PALAEOECOLOGY**

In the Palaeozoic of the Southern Alps, the only record of fishes corresponds to a petalodont tooth (*Petalodus ohioensis*, Safford 1853) from the Upper Carboniferous of the Carnic Alps (Dalla Vecchia, 1988) and to a large number



**Fig. 8.** *Undichna*, Abrahamskraal Formation, Guadalupian, South Africa. **A.** *Undichna quina*, GRAN 1, convex hyporelief; 1 – in-phase, deeply impressed, sinusoidal traces; 2 – out-of-phase trace with large amplitude; 3 – in-phase, shallow, sinusoidal traces. **B.** *Undichna britannica*. SAM-PT K 7877, convex hyporelief. Note the pairs of intertwined, out-of-phase, sinusoidal traces. Numbers are three different *U. britannica*. **C.** *U. britannica*. GRAN 2, convex hyporelief. Note the intersection of two sinusoidal traces that are opposite in phase.

(28 complete impressions and six fragmented) of unclassified fishes (palaeonisciforms or primitive holostei), reported in the upper part of the Val Gardena Sandstone in the Bletterbach Gorge (Fig. 2) by Conti *et al.* (1975). They occur on a tabular sandstone slab, where also tetrapod footprints (*Rhynchosauroides*) are preserved in convex hyporelief. These fish casts show an elongated and fusiform trunk and a maximum length of about 7–8 cm (for the complete description, see Conti *et al.*, 1975, 1977). These fishes are supposed to be adapted to different salinity conditions (Conti *et al.*, 1977).

The fish trail *Undichna* is recorded here for the first time in the Val Gardena Sandstone; and indicates oxygenated environments. The documentation of *U*. cf. *quina* and *U*. *bina* in the Bletterbach section expands the number of the components of the ichnoassociation that to date was composed only of tetrapod footprints and invertebrate trace fossils (Conti *et al.*, 1977; Marchetti *et al.*, 2017c). The tetrapod footprint ichnoassociation of the Val Gardena Formation recently was revised comprehensively (Marchetti *et al.*, 2017a, c) following anatomically related criteria that are crucial for a correct ichnotaxonomic and faunistic interpretation of the footprints (e.g., Voigt *et al.*, 2007; Marchetti *et al.*, 2017b). The *Undichna*-bearing layers include ten different tetrapod ichnotaxa (Fig. 9A): cf. *Batrachichnus* isp. (temnospondyl amphibian), *Capitosauroides* isp. (amphibian), *Dicyno-*

dontipus isp. (cynodont therapsid), Dolomitipes accordii (dicynodont therapsid), cf. Dromopus isp. (neodiapsid), Pachypes dolomiticus (pareiasaurian parareptile), Paradoxichnium problematicum (archosauromorph neodiapsid), Procolophonichnium tirolensis (procolophonoid parareptile), cf. Protochirotherium isp. (archosauriform neodiapsid) and Rhynchosauroides pallinii (neodiapsid). This ichnoassociation is diverse and characterised by the predominance of neodiapsid and parareptile tracks, less common therapsid tracks and rarity of amphibian tracks, reflecting an ideal environment for the development of a complex trophic network (Bernardi et al., 2017). The invertebrate trace fossils are not diverse and include Rhizocorallium, ?Kouphichnium and undetermined invertebrate burrows (Conti et al., 1977). Rhizocorallium is indicative of brackish-water to fully marine conditions (Conti et al., 1977; Knaust, 2013), ?Kouphichnium is typical of coastal environments and the invertebrate burrows indicate oxygenated water.

The lithofacies (tabular, fine-grained, laminated sandstone and mudstone) is indicative of medial to distal floodplain environments, in a marginal marine setting, because of the lagoon interfingering lithofacies of Bellerophon Formation. Thus, it can be hypothesized that a freshwater to brackish marginal marine environment occurred. Interestingly, both specimens studied preserve several small tetrapod footprints on the same surface and UR-NS 34/105 show clear

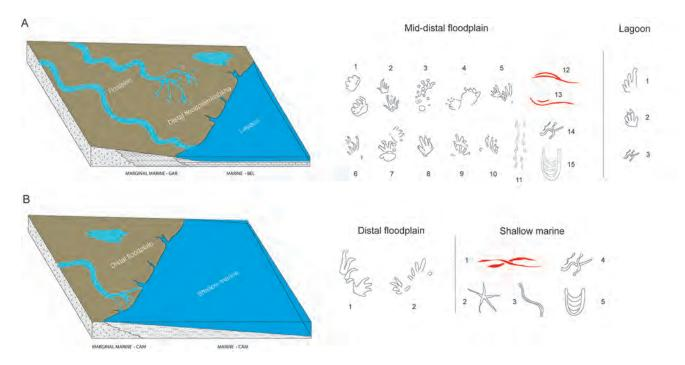


Fig. 9. Idealized palaeoenvironmental reconstructions of the Dolomites in the Late Permian and Early Triassic. A. Late Permian scene: depositional setting of the Val Gardena Sandstone Formation. Ichnoassociation in mid-distal-floodplain palaeoenvironments (1–15). 1 – Pachypes dolomiticus, 2 – Procolophonichnium tirolensis, 3 – Dolomitipes accordii, 4 – Dicynodontipus isp., 5 – Rhynchosauroides pallinii, 6 – cf. Dromopus isp., 7 – cf. Protochirotherium isp., 8 – Paradoxichnium problematicum, 9 – Capitosauroides isp., 10 – cf. Batrachichnus isp., 11 – cf. Kouphichnium isp., 12 – Undichna quina, 13 – Undichna cf. bina, 14 – invertebrate burrows, 15 – Rhizocorallium isp. Ichnoassociation in lagoon palaeoenvironments (1–3). 1 – cf. Capitosauroides isp., 2 – Paradoxichnium isp., 3 – invertebrate burrows. B. Early Triassic scene: depositional setting of the Werfen Formation, Campil member. Ichnoassociation in distal-floodplain palaeoenvironments (1–2). 1 – Rhynchosauroides schochardti, 2 – Rhynchosauroides palmatus. Ichnoassociation in shallow-marine palaeoenvironments (1–5). 1 – Undichna cf. britannica, 2 – Asteriacites lumbricalis, 3 – Gyrochorte comosa, 4 – Planolites beverleyensis, 5 – Diplocraterion habichi.

parallel ripple marks. Both features support a very shallow environment, subject to sudden flooding and drying. Mud cracks and vertisols are known from these lithofacies, and indicate drying events and a semi-arid climate, consistently with the palaeobotany (Massari *et al.*, 1994; Kustatscher *et al.*, 2012). Therefore, the medial-distal floodplain environments at the transition between Val Gardena Sandstone and the shallow marine Bellerophon Formation show direct and indirect proofs of fish occurrences in very shallow, oxygenated and brackish water in a semi-arid environment, characterized by a complex trophic network.

The interfingering lagoon lithofacies (Fig. 9A) could represent an environment more hostile to life evidenced by the occurrence of several opportunistic and non-specialized invertebrates in the basal strata of Bellerophon Formation (e.g., Broglio-Loriga et al., 1988; Venturini, 1990). Nevertheless, invertebrate burrows were also observed in this lithofacies. Therefore, at least occasionally the lagoon was oxygenated and probably permitted the access of fishes to the sea (Marchetti et al., 2017a, in a different locality). Tetrapod footprints associated with the lagoon lithofacies are rarer and less diverse (cf. Capitosauroides isp. and Paradoxichnium isp.; Marchetti et al., 2017a) (Fig. 9A). The producers of these tetrapod footprints may have been better adapted to these conditions; this would explain the different trace fossil composition, compared to the floodplain ichnoassociation.

Following Accordi (1955, 1956), the Lower Triassic Werfen Formation preserves rare fish remains, attributed to *Semionotiforms holostei*, but in more recent times, other authors consider that these forms belong to the Permian Bellerophon Formation (Sirna *et al.*, 1994; Blieck *et al.*, 1997). Leonardi (1960, 1967) report the presence of "Semionodontidae" indet. (Semionotiformes, Osteichthyes) from the base of Campil member in Ziano di Fiemme.

The silty-sandy lithofacies of the Campil member can be referred to a mostly sub-tidal, well oxygenated environment with sandy shoals, on a very shallow seabed, but above the fair-weather wave base (Broglio Loriga *et al.*, 1983; Figs 4C, D, 9B), because of the presence of abundant interference wave ripples, hummocky cross-stratifications and even laminations. The trace fossil composition and the bioturbation style of the Campil member indicate a marginal marine palaeoenvironment, ranging from intertidal to shallow subtidal settings to supratidal at its top (Broglio Loriga *et al.*, 1983).

The occurrence of *Undichna britannica* and the associated sedimentary structures are consistent with a well-oxygenated, shallow environment, in agreement with the presence of abundant invertebrate trace fossils. However, the invertebrate ichnoassociation is not very diversified, including only four ichnospecies (*Asteriacites lumbricalis*, *Gyrochorte comosa*, *Diplocraterion habichi* and *Planolites beverleyensis*) (Fig. 9B) and reflects stressed palaeoenvironmental conditions (Zonneveld, 2011; Baucon and Neto de Carvalho, 2016). The discovery of tetrapod footprints in the upper Werfen Formation (the neodiapsid tracks *Rhynchosauroides schochardti* and *Rhynchosauroides palmatus*; Avanzini and Mietto, 2008, in different localities) is consistent with a shallow-marine environment with occasional or local emersions (Fig. 9B).

# **CONCLUSIONS**

These new discoveries represent the first ichnological evidence of fish swimming activity in the Upper Permian and Lower Triassic units of the Southern Alps. They also are significant in providing new data for a more accurate palaeoenvironmental characterization of the sedimentary units. In particular, the Upper Permian fish trails occur in deposits that were formed in very shallow, calm, brackish and oxygenated distal floodplain and marginal marine environments, in association with abundant and diverse tetrapod tracks and non-diverse invertebrate trace fossils. Conversely, the Lower Triassic *Undichna* were produced on an intertidal to subtidal calm, shallow, marine ramp that also preserved abundant, but not diverse, invertebrate trace fossils.

#### Acknowledgements

A. R. warmly acknowledges J. López-Gómez, R. De la Horra, J. F. Barrenechea and V. Borruel-Abadía for interesting discussions during the field excursion in the Dolomites. A. R. and P. G. also acknowledge Project CGL2014-52699P of the Spanish Ministry of Economy and Competitiveness. We are grateful to M. Fornasiero (University of Padua), M. R. Palombo, U. Nicosia and P. Citton (University of Rome) for the access to the collections in their care. We acknowledge reviewers R. N. Melchor and L. A. Buatois and ASGP guest editor Matteo Belvedere for their detailed and insightful remarks.

#### REFERENCES

Accordi, B., 1955. Archaeolopidotus leonardii n. gen., n. sp. e altri pesci Permo-werfeniani delle Dolomiti. Memorie Istituto Geologico Mineralogico Università di Padova, 19: 1–29.

Accordi, B., 1956. A new genus of Lower Triassic holostean fish from the Dolomite Alps. *Journal of Paleontology*, 30: 345–351.

Anderson, A. M., 1970. An analysis of supposed fish trails from interglacial sediments in the Dwyka series near Vryheid, Natal. In: Haughton, S. H. (ed.), *Proceedings Papers 2<sup>nd</sup> I.U.G.S. Gondwana Symposium*, *South Africa*, C.S.I.R., Pretoria, pp. 637–647.

Anderson, A. M., 1976. Fish trails from the Early Permian of South Africa. *Palaeontology*, 19: 397–409.

Avanzini, M., Bernardi, M. & Nicosia, U., 2011. The Permo-Triassic tetrapod faunal diversity in the Italian Southern Alps. In: Ahmad Dar, I. & Ahmad Dar, M. (eds), *Earth and Environmental Sciences*, InTech, Rijeka, pp. 591–608.

Avanzini, M. & Mietto, P., 2008. Lower and Middle Triassic footprints-based biochronology in the Italian Southern Alps. *Oryctos*, 8: 3–13.

Baucon, A. & De Carvalho, C. N., 2016. Stars of the aftermath: Asteriacites beds from the Lower Triassic of the Carnic Alps (Werfen Formation, Sauris di sopra), Italy. *Palaios*, 31: 161–176.

Bauer, K., Kustatscher, E., Butzmann, R., Fischer, T. C., van Konijnenburg-van Cittert, J. H. A. & Krings, M., 2014. Gynkgophytes from the Upper Permian of the Bletterbach Gorge. *Rivista Italiana di Paleontologia e Stratigrafia*, 120: 271–279.

Bernardi, M., Klein, H., Petti, F. M. & Ezcurra, M. D., 2015. The origin and early radiation of Archosauriforms: Integrating the skeletal and footprint record. *PLoS ONE*, 10 (6): e0128449.

- Bernardi, M., Petti, F. M., Kustatscher, E., Franz, M., Hart-kopf-Fröder, C., Labandeira, C. C., Wappler, T., van Konijnenburg-van Cittert, J. H. A., Peecook, B. R. & Angielczyk, K. D., 2017. Late Permian (Lopingian) terrestrial ecosystems: A global comparison with new data from the low latitude Bletterbach Biota. *Earth-Science Reviews*, 175: 18–43.
- Blieck, A., Conti, M. A., Dalla Vecchia, F. M., Fluegel, H. W., Gand, G., Hubmann, B., Lelievre, H., Mariotti, N., Nicosia, U., Poplin, C., Schneider, J. W. & Werneburg, R., 1997. Palaeozoic vertebrates of the Alps: a review. *Bulletin de la Societé Géologique de France*, 168: 343–350.
- Bordy, E. M., Linkermann, S. & Prevec, R., 2011. Palaeoecological aspects of some invertebrates trace fossils from the midto Upper Permian Middleton Formation (Adelaide Subgroup, Beaufort Group, Karoo Supergroup), Eastern Cape, South Africa. *Journal of African Earth Sciences*, 61: 238–244.
- Brandner, R., Horacek, M., Keim, L. & Scholger, R., 2009. The Pufels/Bulla road section: deciphering environmental changes across the Permian-Triassic boundary to the Olenekian by integrated litho-, magneto- and isotope stratigraphy. A field trip guide. *GeoAlp*, 6 S: 116–132.
- Broglio Loriga, C., Goczan, F., Haas, J., Lenner, K., Neri, C., Oravecz Sheffer, A., Posenato, R., Szabo, I. & Toth Mak, A., 1990. The Lower Triassic sequences of the Dolomites (Italy) and Transdanubian Mid-Mountains (Hungary) and their correlation. *Memorie Scienze Geologiche Università Padova*, 42: 41–103.
- Broglio Loriga, C., Masetti, D. & Neri, C., 1983. La Formazione di Werfen (Scitico) delle Dolomiti occidentali. *Rivista Italiana di Paleontologia e Stratigrafia*, 88: 501–598.
- Buatois, L. & Mángano, G., 1993. Trace fossils from a Carboniferous turbiditic lake: implications for the recognition of additional nonmarine ichnofacies. *Ichnos*, 2: 237–258.
- Buatois, L. & Mángano, G., 1994. Pistas de peces en el Carbonifero de la Cuenca Paganzo: Su significado estratigráfico y paleoambiental. *Ameghiniana, Revista de la Associación Paleontológica Argentina*, 31: 33–40.
- Buatois, L. & Mángano, G., 2011. *Ichnology: Organism–Substrate Interactions in Space and Time*. Cambridge University Press, Cambridge, 358 pp.
- Buatois, L. A., Netto, R. G. & Mángano, G., 2010. Ichnology of late Paleozoic postglacial transgressive deposits in Gondwana: Reconstructing salinity conditions in coastal ecosystem affected by strong meltwater discharge. *Geological Society of America, Special Paper*, 468: 149–173.
- Cameron, B., Wood, D. & Van Dommelen, R., 1998. Vertebrate and invertebrate trace fossils from the Horton Bluff Formation (Lower Carboniferous) of Nova Scotia. *Mining Matters* for Nova Scotia, 98: 6.
- Cardonatto, M. C. & Melchor, R. N., 2014. Biomechanical analysis of fish swimming trace fossils (*Undichna*): preservation and mode of locomotion. In: Hembree, D. I., Platt, B. F. & Smith, J. J. (eds), *Experimental approaches to understanding fossil organism. Topics in Geobiology*, 41. Springer Science+Business Media, Dordreicht, pp. 265–303.
- Cassinis, G., Cortesogno, L., Gaggero, L., Massari, F., Neri, C., Nicosia, U. & Pittau, P. (eds), 1999. Stratigraphy and facies of the Permian deposits between Eastern Lombardy and the Western Dolomites. Field Trip Guidebook. International Field Conference on "The Continental Permian of the South-

- ern Alps and Sardinia (Italy). Regional Reports and General Correlations". Earth Science Department, Pavia University, Italy, 157 pp.
- Cassinis, G., Massari, F., Neri, C. & Venturini, C., 1988. The continental Permian in the Southern Alps (Italy). A review. *Zeitschrift für Geologische Wissenschaften*, 16: 1117–1126.
- Cassinis, G., Perotti, C. R. & Ronchi, A., 2012. Permian continental basins in the Southern Alps (Italy) and peri-Mediterranean correlations. *International Journal of Earth Sciences*, 101: 129–157.
- Ceoloni, P., Conti, M. A., Mariotti, N. & Nicosia, U., 1986. New Late Permian tetrapod footprints from Southern Alps. *Memorie della Società Geologica Italiana*, 34: 45–65.
- Citton, P., Nicolosi, I., Carluccio, R. & Nicosia, U., 2016. Unveiling trampling history through trackway interferences and track preservational features: a case study from the Bletterbach gorge (Redagno, Western Dolomites, Italy). *Palaeontologia Electronica*, 19.2.20A: 1–20
- Conti, M. A., Leonardi, G., Mariotti, N. & Nicosia, U., 1975. Tetrapod footprints, fishes and molluscs from the Middle Permian of the Dolomites (N. Italy). *Memorie Geopaleontologiche, Università di Ferrara*, 3: 141–150.
- Conti, M. A., Leonardi, G., Mariotti, N. & Nicosia, U., 1977. Tetrapod footprints of the "Val Gardena Sandstone" (North Italy). Their paleontological, stratigraphic and paleoenvironmental meaning. *Palaeontographia Italica*, 70, *Nuova Serie*, 40: 1–91.
- Conti, M. A., Leonardi, G., Mietto, P. & Nicosia, U., 2000. Orme di tetrapodi non dinosauriani del Paleozoico e Mesozoico in Italia. In: Leonardi, G. & Mietto, P. (eds), *Dinosauri in Italia. Le orme giurassiche dei Lavini di Marco (Trentino) e gli altri resti fossili italiani*. Accademia Editoriale, Pisa, pp. 297–320.
- Conti, M. A., Mariotti, N., Nicosia, U. & Pittau, P., 1997. Selected bioevents succession in the continental Permian of the Southern Alps (Italy): improvements of intrabasinal and interregional correlations. In: Dickins, M., Zunyi, Y., Yhongfu, Y., Lucas, S. G. & Acharyya, S. J. J. (eds), Late Palaeozoic and Early Mesozoic Circum-Pacific Events and Their Global Correlation. Cambridge University Press, Cambridge, pp. 51–65.
- Costeur, L. & Ezquerra, R., 2009. Early Cretaceous fish trails from La Roja, Spain. *Cretaceous Research*, 30: 1027–1030.
- Dalla Vecchia, F. M., 1988. First record of a petalodont (*Petalodus ohioensis* Safford, 1853) from the Alps. *Gortania-Atti del Museo Friulano di Storia Naturale*, 9: 47–56.
- Feng, X., Chen, Z.-Q., Benton, M. J., Wu, S., Bottjer, D. J. & Thompson, J. R., 2017. A diverse trackway-dominated marine ichnoassemblage from the Lower Triassic in the northern Paleotethys: Ichnology and implications for biotic recovery. *Palaeogeography, Palaeoclimatology, Palaeoecology*, https://doi.org/10.1016/j.palaeo.2017.11.059.
- Fillmore, D. L., Lucas, S. G. & Simpson, E. L., 2011. The fish swimming trace *Undichna* from the Mississippian Mauch Chunk Formation, Eastern Pennsylvania. *Ichnos*, 18: 27–34.
- Fliri, F., Bortenschlager, S., Felber, H., Heissel, W. & Resch, W. 1970. Der Bänderton von Baumkirchen (Inntal, Tirol) eine neue Schlüsselstelle zur Kenntnis der Würm-vereisung der Alpen. Zeitschrift für Gletscherkunde und Glazialgeographie, 6: 5–35.

- Gianolla, P., De Zanche, V. & Mietto, P., 1998. Triassic sequence stratigraphy in the Southern Alps (Northern Italy): definition of sequences and basin evolution. In: De Graciansky, P.-C., Hardenbol, J., Jacquin, T. & Vail, P. R. (eds), Mesozoic and Cenozoic Sequence Stratigraphy of European Basins. SEPM Special Publications, 60: 719–747.
- Gianolla, P. & Jacquin, T., 1998. Triassic sequence stratigraphic framework of western European basins. In: De Graciansky, P. C., Hardenbol, J., Jacquin, T. & Vail, P. R. (eds), Mesozoic and Cenozoic Sequence Stratigraphy of European Basins. SEPM Special Publication, 60: 643–650.
- Gibert, J. M., 2001. *Undichna gosiutensis*, isp. nov.: a new fish trace fossil from the Jurassic of Utah. *Ichnos*, 8: 15–22.
- Gibert, J. M., Buatois, L. A., Fregenal-Martinez, M. A., Mángano, M. G., Ortega, F., Poyato-Ariza, F. J. & Wenz, S., 1999. The fish trace fossil *Undichna* from the Cretaceous of Spain. *Palaeontology*, 42: 409–427.
- Italian IGCP 203 Group (eds), 1986. Field Guide-Book of Permian and Permian-Triassic Boundary in the South-Alpine Segment of the Western Tethys. Project n. 203 SGI Brescia, July 1986. Tipolitografica Commerciale Pavese, 180 pp.
- Higgs, R., 1988. Fish trails in the Upper Carboniferous of South-West England. *Palaeontology*, 31: 255–272.
- Hofmann, R., Goudemand, N., Wasmer, M., Bucher, H., & Hautmann, M., 2011. New trace fossil evidence for an early recovery signal in the aftermath of the end-Permian mass extinction. *Palaeogeography, Palaeoclimatology, Palaeo*ecology, 310: 216–226.
- Hofmann, R., Hautmann, M. & Bucher, H., 2015. Recovery dynamics of benthic marine communities from the Lower Triassic Werfen Formation, northern Italy. *Lethaia*, 48: 474–496.
- Knaust, D., 2013. The ichnogenus *Rhizocorallium*: Classification, trace makers, palaeoenvironments and evolution. *Earth-Science Reviews*, 126: 1–47.
- Kustatscher, E., Bauer, K., Butzmann, R., Fischer, T. C., Meller, B., van Konijnenburg-van Cittert, J. H. A. & Kerp, H., 2014. Sphenophytes, pteridosperms and possible cycads from the Wuchiapingian (Lopingian, Permian) of Bletterbach (Dolomites, Northern Italy). Review of Palaeobotany and Palynology, 208: 65–82.
- Kustatscher, E., van Konijnenburg-van Cittert, J. H. A., Bauer, K., Butzmann, R., Meller, B. & Fischer, T. C., 2012. A new flora from the Upper Permian of Bletterbach (Dolomites, N-Italy). *Review of Palaeobotany and Palynology*, 182: 1–13.
- Kustatscher, E., Bernardi, M., Petti, F. M., Franz, M., van Konijnenburg-van Cittert, J. & Kerp, H., 2017. Sea-level changes in the Lopingian (late Permian) of the northwestern Tethys and their effects on the terrestrial palaeoenvironments, biota and fossil preservation. *Global and Planetary Change*, 148: 166–180.
- Labandeira, C. C., Kustatscher, E. & Wappler, T., 2016. Floral Assemblages and Patterns of Insect Herbivory during the Permian to Triassic of Northeastern Italy. *PLoS ONE 11(11):* e0165205.
- Leonardi, G., 1987. *Glossary and Manual of Tetrapod Footprint Palaeoichnology*. Departamento Nacional Produçáo Mineral, Brasilia, 117 pp.
- Leonardi, P., 1951. Orme di tetrapodi nelle Arenarie di Val Gardena (Permiano medio-inferiore) dell'Alto Adige Sud-orientale. Memorie Istituto di Geologia Università di Padova, 16: 1–15.

- Leonardi, P., 1960. Campagne geo-paleontologiche 1957–1959 nella regione Dolomitica e nei colli Berici. *La Ricerca Scientifica*, 30: 2062–2093.
- Leonardi, P., 1967. Werfeniano (Trias inferiore). In: Leonardi, P. (ed.), *Le Dolomiti: geologia dei monti tra l'Isarco e il Piave*, 1: 107–123.
- Leonardi, P., Conti, M. A., Leonardi, G., Mariotti, N. & Nicosia, U., 1975. Pachypes dolomiticus n. gen. n. sp.; Pareiasaur footprint from the "Val Gardena Sandstone" (Middle Permian) in the western Dolomites (N. Italy). Atti Accademia Nazionale dei Lincei Rendiconti Classe Scienze Fisiche, Matematiche, Naturali, Serie 8, 57: 221–232.
- Lucas, S. G., Lerner, A. J., Bruner, M. & Shipman, P., 2004. Middle Pennsylvanian ichnofauna from Eastern Oklahoma, USA. *Ichnos*, 11: 45–55.
- Lu, Z., Hou, J., Chen, B., Hao, C. & Li, X., 2004. Genetic interpretation of fish swimming trails and calculation of fish body length in the Late Triassic Hengsham, Shaanxi Province, China. Science in China, Serie D, Earth Sciences, 47: 272–279.
- Lu, T., Wang, Z., Yang, X. & Zhang, X., 2012. First record of Lower Triassic *Undichna* spp. fish swimming traces from Emei, Sichuan Province, China. *Chinese Science Bulletin*, 57: 1320–1324.
- Marchetti, L., Belvedere, M. & Mietto, P., 2017a. Lopingian tetrapod footprints from the Venetian Prealps, Italy: New discoveries in a largely incomplete panorama. *Acta Palaeontologica Polonica*, 62: 801–817.
- Marchetti, L., Mujal, E., & Bernardi, M., 2017b. An unusual *Amphisauropus* trackway and its implication for understanding seymouriamorph locomotion. *Lethaia*, 50: 162–174.
- Marchetti, L., Voigt, S. & Klein, H., 2017c. Revision of Late Permian tetrapod tracks from the Dolomites (Trentino-Alto Adige, Italy). *Historical Biology*, doi: 10.1080/08912963.2017.1391806.
- Massari, F., Conti., M. A., Fontana, D., Helmold, K., Mariotti, N.,
  Neri, C., Nicosia, U., Ori, G. G., Pasini, M. & Pittau, P., 1988.
  The Val Gardena Sandstone and the Bellerophon Formation in the Bletterbach gorge (Alto Adige, Italy): biostratigraphy and sedimentology. *Memorie Scienze Geologiche Università Padova*, 40: 229–273.
- Massari, F. & Neri, C., 1997. The infill of a supradetachment (?) basin: the continental to shallow-marine Upper Permian succession of Dolomites and Carnia (Italy). Sedimentary Geology, 110: 181–221.
- Massari, F., Neri, C., Pittau, P., Fontana, D. & Stefani, C., 1994. Sedimentology, palynostratigraphy and sequence stratigraphy of a continental to shallow-marine rift- related succession: Upper Permian of the eastern Southern Alps (Italy). *Memorie Scienze Geologiche Università Padova*, 46: 119–243.
- Mietto, P., 1986. Orme di tetrapodi nella Formazione di Werfen del Recoarese. *Rivista Italiana di Paleontologia e Stratigra-fia*, 92: 321–326.
- Minter, N. J. & Braddy, S. J., 2006. The fish and amphibian swimming traces *Undichna* and *Lunichnium*, with examples from the Lower Permian of New Mexico, USA. *Palaeontology*, 49: 1123–1142.
- Morrissey, L. B., Braddy, S. J., Bennett, J. P., Marriott, S. B. & Tarrant, P. R., 2004. Fish trails from the Lower Old Red Sandstone of Tredomen Quarry Powys, Southeast Wales. *Geologi*cal Journal, 39: 337–358.

- Neri, C., 2007. Formazione di Werfen: In: Cita, M. B., Abbate, E., Aldighieri, B., Balini, M., Conti, M. A., Falorni, P., Germani, D., Groppelli, G., Manetti, P. & Petti, F. M. (eds), Carta Geologica d'Italia 1:50.000, Catalogo delle Formazioni, Unità tradizionali (1). Quaderni serie III, 7, Fascicolo VI. APAT, Dipartimento Difesa del Suolo, Servizio Geologico d'Italia. Roma, pp. 83–86.
- Neri, C., Gianolla, P., Furlanis, S., Caputo, R. & Bosellini, A., 2007. Note Illustrative della Carta Geologica d'Italia alla scala 1:50.000, Foglio 029 Cortina d'Ampezzo. Roma: Systemcart, pp. 1–200.
- Porada, H. & Bouougri, E., 2007. Wrinkle structures a critical review. *Earth Science Review*, 81: 199–215.
- Richthofen, F., von, 1860. Geognostische Beschreibung der Umgegend von Predazzo, S. Cassian und der Seisser Alpe in Südtirol. Perthes, Gotha, 327 pp.
- Seilacher, A., 1967. Bathymetry of trace fossils. *Marine Geology*, 5: 413–428.
- Sirna, G., Dalla Vecchia, F. M., Muscio, G. & Piccoli, G., 1994. Catalogue of Paleozoic and Mesozoic vertebrates and vertebrate localities of the Tre Venezie area (North Eastern Italy). *Memorie di Scienze Geologiche di Padova*, 46: 255–281.
- Soler-Gijón, R. & Moratalla, J. J., 2001. Fish and tetrapod trace fossils from the Upper Carboniferous of Puertollano, Spain. *Palaeogeography, Palaeoclimatology, Palaeoecology*, 171: 1–28.
- Stefani, M., Furin, S. & Gianolla, P., 2010. The changing climate framework and depositional dynamics of Triassic carbonate platforms from the Dolomites, *Palaeogeography, Palaeocli*matology, *Palaeoecology*, 290: 43–57.
- Todesco, R. & Avanzini, M., 2008. First record of the fish trace fossil *Undichna* from the Middle Triassic of Italy. *Studi Trentini di Scienze Naturali, Acta Geologica*, 83: 253–257.

- Trewin, N. H., 2000. The ichnogenus *Undichna*, with examples from the Permian of the Falkland Islands. *Palaeontology*, 43: 979–997.
- Turek, V., 1989. Fish and amphibian trace fossils from Westphalian sediments of Bohemia. *Palaeontology*, 32: 623–643.
- Twitchett, R. J. A., 2000. High resolution biostratigraphy for the Lower Triassic of northern Italy, *Palaeontological Association Newsletters*, 43: 19–22.
- Twitchett, R. J. & Wignall, P. B., 1996. Trace fossils and the aftermath of the Permo-Triassic mass extinction: evidence from northern Italy. *Palaeogeography, Palaeoclimatology, Palaeoecology*, 124: 137–151.
- Valentini, M., Conti, M. A. & Mariotti, N., 2007. Lacertoid footprints of the Upper Permian Arenaria di Val Gardena formation (Northern Italy). *Ichnos*, 14: 193–218.
- Valentini, M., Nicosia, U. & Conti, M. A. 2009. A re-evaluation of *Pachypes*, a pareiasaurian track from the Late Permian. *Neues Jahrbuch für Geologie und Paläontologie*, 251: 71–94.
- Venturini, C., 1990. *Geologia delle Alpi Carniche centro-orientali*. Edizione Museo Friulano di Storia Naturale, Comune di Udine, 36, 217 pp.
- Voigt, S., Berman, D. S., & Henrici, A. C., 2007. First well-established track-trackmaker association of Paleozoic tetrapods based on *Ichniotherium* trackways and diadectid skeletons from the Lower Permian of Germany. *Journal of Vertebrate Paleontology*, 27: 553–570.
- Wisshak, K., Volohonsky, E. & Blomeier, D., 2004. Acanthodian fish trace fossils from the Early Devonian of Spitsbergen. *Acta Palaeontologica Polonica*, 49: 629–634.
- Zanche, V., Gianolla, P., Mietto, P., Siorpaes, C. & Vail, P., 1993.
   Triassic sequence stratigraphy in the Dolomites (Italy).
   Memorie di Scienze Geologiche, 45: 1–27
- Zonneveld, J.-P., 2011. Suspending the rules: unraveling the ichnological signature of the Lower Triassic post-extinction recovery interval. *Palaios*, 26: 677–681.